
Footways (Reconstruction & Slurry Seal) Site List - Melksham & Bradford on Avon Areas


Division	Community	Road N°	Site Name	Est Area of Site (m²)	USRN N°	Street Atlas Reference	Priority	Type of Treatment	Year Added	Year Complet
Otan and an and										
Structrual	work									
Central	Melksham	Linked footway	Ebenezer Chapel Footway Union Street to KGVPF	30	3900F90630/00001		1	Structural Work	2017	
Maintenan	ce work									
Central	Melksham	U/C	Willow Crescent, Broughton Gifford	100	3900876401/00001			Recon	2017	
Central	Melksham	U/C	Sherwood Walk	128	3900F91640/00009			Slurry Seal	2018	
Central	Melksham	U/C	Sherwood Avenue, Melksham	1900	3900916417/00001			Slurry Seal	2017	
Central	Melksham	Linked footway	Between Sherwood Ave and Church Lane, Melksham	240	3900F91640/00014	Page 94 C6		Slurry Seal	2009	
Central	Melksham		King Street Car Park access	75	3900C381 1/00035				2018	
Central	Melksham	U/C	Acre Close, Steeple Ashton	330	3900905604/00001			Recon	2017	
Central	Melksham	U/C	Tower Road Linked footways	270	3900F91640/33/34			Slurry Seal	2018	
Central	Melksham	U/C	Wiltshire Crescent, Melksham	340	3900F91630/88/89/90			Slurry Seal	2018	
Central	Melksham	U/C	Halfax Road, Bowerhill Leading from school through tree avenue	300				Recon	2019	
Central	Melksham	C19	High Street Steeple Ashton o/s Shop	75	3900C19 1/00045			Slabs	2017	
Central	Melksham	A361	TROWBRIDGE ROAD C226 THE STOCKS TO C20 THE BELL X-RDS	2200						
Central	Melksham	C395	High Street, Semington (both sides) from Hunt Close to Pound Lane.	1060	3900C395 1/00035			recon	2019	
Central	Melksham	U/C	Dean Close, Melksham	400	3900916420/00001			Slurry Seal	2017	
Central	Melksham	C381	Semington Road, Melksham Hazlewood Road to St Micheals Roundabout	220	3900C381 1/00035			Recon	2018	
Central	Melksham	U/C	St Michaels Road, Melksham	1640	3900906310/00002	Page 94-A3		Slurry Seal	2009	ļ
Central	Melksham	U/C	Rear of 1 Ferris Grove linked footway	170	3900F91631/00011			Slurry Seal	2018	ļ
Central	Melksham	U/C	Mead Park, Atworth	1389.6	3900866506/00001	Page 84 F1		Recon	2009	
Central	Melksham		o/s 11 Church Lane	20	3900916421/00001			Recon	2018	
Central	Melksham	U/C	Berkeley Close	180	3900906211/00001			Slurry Seal	2017	
Central	Melksham	C169	Bradford Rd, Atworth. Outside of school	60	3900C169 1/00031	Page 92 E8		Recon	2009	
Central	Melksham	U/C	Lancaster Road, Bowerhill, Melksham.	200	3900C400 1/00038	Page 94 B1		Recon	2009	
Central	Melksham	A365	Bath Road, Shurnhold Rail bridge industrial access	120	3900A365 1/00050			Recon	2016	
Central	Melksham	U/C	Kennedy Avenue, Whitley							
Central	Melksham	F91640/24	ADJACENT 8 HEATHCOTE TO ADJACENT 7 B		ROAD				ļ	
Central	Melksham	A365/192	BATH ROAD 40 MPH DEVIZES ROAD TO RED	STOCKS						
Central	Melksham	B3353/103	Bath Road A365 TO 30 MPH SHAW							
Central	Melksham	A365/140	BATH ROAD B3353 CORSHAM ROAD TO DU	NCH LANE						




Central	Melksham	B3107/196	BRADFORD ROAD FM C212 MELKSHAM LAN	BRADFORD ROAD FM C212 MELKSHAM LANE TO A350 ROUNDABOUT					
Central	Melksham	UC886607/5	KENNEDY AVENUE						
Central	Melksham	C400/138	LANCASTER ROAD MELKSHAM						
Central	Melksham	C400/151	LYSANDER ROAD MELKSHAM						
Central	Melksham	A3102	Sandridge Road at the rear of 11, 15 and 23 Redwing Road, Melksham	120	3900A31021/00020		recon	2019	
					_				

West	Bradford on Avor	U/C	Upper Regent Park, Bradford on Avon o/s 46	16	3900826021/00001	11	Patch	2017	2017
West	Bradford on Avor		French Grass, St Margarets Hill to Upper Regents Place	140	3900F82600/00065	2	Overlay	2017	2017
West	Melksham	U/C	Church Walk, Melksham	110	3900906339/00001	4	Slabs	2017	2017
West	Melksham	U/C	Forester Park Road, Melksham o/s No1	10	3900916316/00001	1	Patch	2017	2017
West	Melksham	U/C	Peppercorn Orchard, Great Hinton	360	3900905903/00001	4	Slurry Seal	2017	2017
West	Melksham	U/C	Little John Avenue, Melksham	700	3900916435/00001	5	Recon	2017	2017
West	Melksham	C200	Blackmore Road, Melksham o/s Coop 1 to 3 & 31 to 33	136	3900C398 1/00027	6	Slab/Patching	2017	2017

West	Bradford on Avor	B3107	Silver Street, Bradford on Avon in front of shops	75	3900B31071/00005		Kerbing	2017	
West	Bradford on Avor	B3107	The Street & Midlands Holt alongside recreation ground and parish hall	270	3900B31071/00047		Recon	2017	
West	Melksham	C211	The Street Broughton Gifford o/s 41 to Manor House	75	3900C211 1/00081	12	Recon	2017	
West	Melksham		Poulshot			7	Slurry Seal	2017	
West	Bradford on Avor	U/C	Tyning Road, Winsley o/s 60, 62, 85 & 87	100	3900806107/00002	5	recon	2017	





Comments made by Area Highway Engineer
Structural stability work to stabilise stream bank.
possilbe Slurry seal site
Requires kerb line adjustment

Submitted by Parish council
Repair all broken slabs along this section. Area is a
conservation area.
submitted by Parish Council

submitted by Parish Council

his site could be Grip fibred provided large scale
patching is carried out.
Ponding issue
Patching work around root damage.
o be included as part of the A350 improvement
vorks,

Patch footway to remove ponding area. Improvement project

Blue diamond pavior footway to be relaid. Paviors to suit existing as area is within the conservation area

Patch tree root damage - on area patching list

The area may need some local patching.

Slab work out side of coop and 2 patching sites

Rotate stone kerbing through 90⁰ to make stronger to vehicle over runs

Site proposed as part of CATG project.